# DEMOGRAPHIC SUMMARY

1317-1953 Tascosa Rd

Ring of 1 mile

#### **KEY FACTS**

3,805

Population



1,498

48.1

Median Age

\$84,584

Median Disposable Income

### **EDUCATION**

3.8%

No High School Diploma



17.0%

High School



34.0%

Some College/ Associate's Degree



45.1%

Bachelor's/Grad/Prof Degree



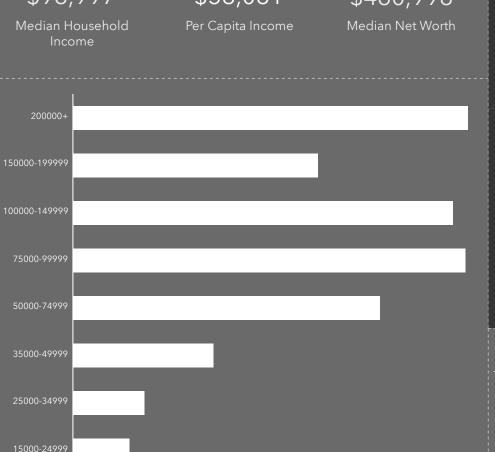
\$98,997

0-14999



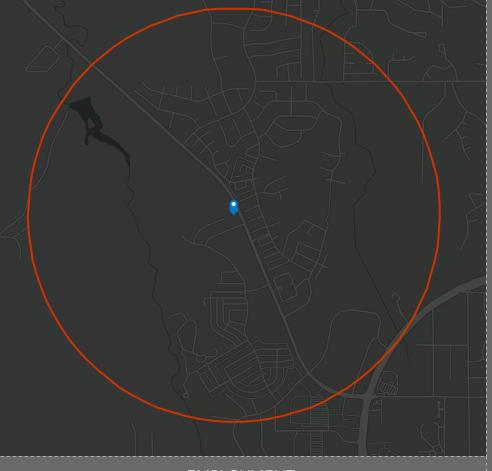


\$460,998



20 40 60 80 100 120 140 160 180 200 220 240 <u>260 280</u>

HOUSEHOLD INCOME



## **EMPLOYMENT**

9.5%



White Collar



Blue Collar



Services



Rate

esri

Source: This infographic contains data provided by Esri (2023, 2028). © 2024 Esri

# DEMOGRAPHIC SUMMARY

1317-1953 Tascosa Rd

Ring of 3 miles

#### **KEY FACTS**

30,507

Population



12,705

37.9

Median Age

\$45,092

Median Disposable Income

## **EDUCATION**

11.9%

No High Diploma



29.1%

High School



31.5%

Some College/ Associate's Degree



27.4%

Bachelor's/Grad/Prof Degree



\$51,610

Median Household

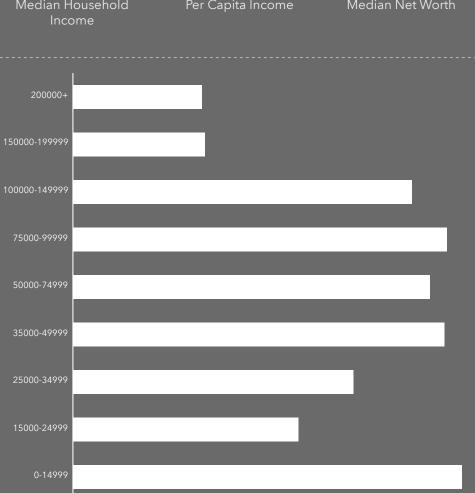


Per Capita Income



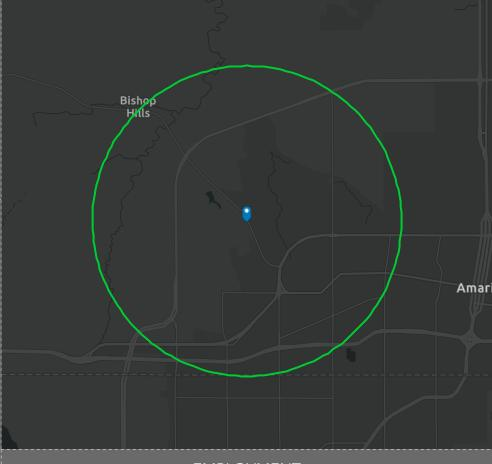
\$52,879

Median Net Worth



HOUSEHOLD INCOME

800 1,000 1,200 1,400 1,600 1,800









Blue Collar

26.0%

21.3%



esri

Rate

Source: This infographic contains data provided by Esri (2023, 2028). © 2024 Esri

# DEMOGRAPHIC SUMMARY

1317-1953 Tascosa Rd

Ring of 5 miles

### **KEY FACTS**

93,649

Population



39,622

39.4

Median Age

\$47,718

Median Disposable Income

## **EDUCATION**

10.3%

No High School Diploma



26.8%

High School



31.7%

Some College/ Associate's Degree



31.2%

Bachelor's/Grad/Prof Degree



\$54,737

150000-199999

100000-149999

75000-9999

35000-4999

0-14999

Median Household



Per Capita Income

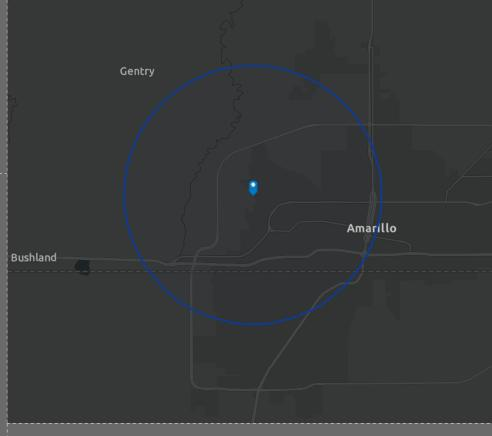
500 1,000 1,500 2,000 2,500 3,000 3,500 4,000 4,500 5,000 5,500 6,000

HOUSEHOLD INCOME



\$85,491

Median Net Worth



### **EMPLOYMENT**



White Collar



19.6%

2.7% 23.2%

Rate

esri

Source: This infographic contains data provided by Esri (2023, 2028). © 2024 Esri